Bourgogne Franche Comté



Navigation Guide

Follow LocaboatHolidays on

1

SOS 1

Helpful tip: download a QRCodeApp


Ahoy, Captains! Create your own route..





Week-ends et Short Weeks

(mini-weeks)





Week-ends and Short Weeks

Week-ends

Town	Navigation time	Number of locks	
Rully	1h30	3	
Chagny	1h	/	
Santenay	2h30	4	
St Leger sur Dheune			
St Julien sur Dheune	4h35	11	



Short Weeks

Town	Navigation time	Number of locks
Chalon	45 min	1
Fragnes	3h20	8
Rully	1h30	3
Chagny	1h	/
Santenay	2h30	4
St Leger sur Dheune		
St Julien sur Dheune	3h	11
Montchanin	3h	8
Montceau les Mines	4h25	9

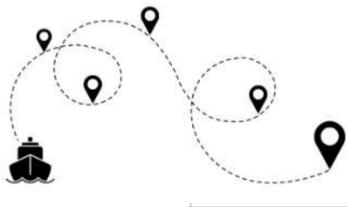




Suggested day-by-day routes from St Leger sur Dheune

Week-end

Departure base	Saturday	Arrival base
St Leger sur Dheune	St Julien sur Dheune	St Leger sur Dheune
St Leger sur Dheune	Chagny	St Leger sur Dheune



Departure base	Tuesday	Wednesday	Arrival base
St Leger sur Dheune	St Julien sur Dheune	Ecuisses	St Leger sur Dheune
St Leger sur Dheune	Chagny	Rully	St Leger sur Dheune



Mini-week

Information about the Locks

On the SâoneRiver, between St-Jean-de-Losneand Mâcon, the locks are automatic and operated by a lock keeper.

On the SeilleRiver, the locks are manual and operated by the boaters.

Most of the locks in this region are automatic and operated by the boaters themselves; they are triggered by rotating a "percherod" suspended above the stream or by passing in front of a sensor located on the

bank.

For more information, please see the navigation guide. Do not hesitate to consult our tutorial with the following link : www.youtube.com/watch?v=FFyU1WK6Uhg



	1
LA SAONE	CANA CENTRE
9am -7pm	9am -6
	closed May 1st ly 14th e SeilleRiver)

www.locaboat.com



AL DU , SEILLE

:30pm






Quick History Points:

Le chateau de Rully(castle) :

This castle has been majestically enthroned on its rocky outcrop since the 12th century and offers a magnificent panorama of the Chalonnaisecoast. The owner of the premises, a descendant of the Lord of Rullywho erected the castle more than 800 years ago, is happy to receive visitors throughout the year. Each visit is unique and authentic.



Le chateau de Santenay(castle)

Château de Santenayis one of the largest estates in Burgundy. This prestigious heritage, consisting of a Castle renowned for its glazed tile roof and a 95 hectare vineyard, is the fruit of a centuries-old heritage closely linked to the history of Burgundy's viticulture.



Discovering the Canal du Centre (heading South)

Saint Leger surDheune:

If you appreciate good wine, the base of Saint Léger-sur-Dheunewill delight you in every way.

Going down the Canal du Centre, you will cross the most prestigious vineyards of Burgundy such as Côte de Beauneand the Côte Chalonnaise. Along the Dheunevalley, Mercurey, Santenay, where the 13th century St-Jeande-Narossechurch dominates the vines, Montrachet, with its famous white wines or Rullyand its 12th century castle, all produce famous wine vintages .



www.locaboat.com



Montchanin:

This town is located in the heart of the Saôneet Loire, surrounded by low altitude mountains which form the granite mountains of Charolais and Autunois, close to the famous Burgundy wine trail. With activity zones and artisanal craft areas, as well as various shops, a weekly market (every Wednesday morning in the town center), plus hotels and restaurants which offer you a warm welcome from the Montchaninois.

Montceaules Mines :

Bestowed with many public facilities and services, as well as benefiting from magnificent green and natural spaces, Montceau offers a quality living environment. It is the youngest town in the department of Saône-et-Loire, -150 years old in 2006 -, the town of Montceau-les-Mines has managed to preserve its identity, its heritage while being resolutely turned towards the future. The town is colorful with its repainted facades thanks to a color plan implemented in 1995.







Discovering the Canal du Centre (heading North)

Saint Leger surDheune:

If you appreciate good wine, the base of Saint Léger-sur-Dheune will delight you in every way. Going down the Canal du Centre, you will cross the most prestigious vineyards of Burgundy such as Côte de Beaune and the Côte Chalonnaise.

Along the Dheunevalley, Mercurey, Santenay, where the 13th century St-Jean-de-Narosse church dominates the vines, Montrachet, with its famous white wines or Rullyand its 12th century castle, all produce famous wine vintages .



Santenayis a charming locality of a thousand inhabitants, leaning against the mountain and exposed to the south, which lives to the rhythm of the vine and the wine. Santenay has been a Spa & Health Resort since 1968. Its beneficial waters -the most lithinizedin Europe -and its fabulous wines create conditions conducive to a certain sweetness of life. Lovers of strolls and walks are seduced by the beauty of its slopes and by the panoramic view offered at the top of Mont de Sène, also called Montagnedes TroisCroix (the mountain of three crosses). Saint Jean de Narosse, a 13th century Romanesque church, attracts specialists in Burgundianreligious art, while the Casino de Santenay and its slot machines attract gambling enthusiasts.





Chagny:

Located between the Côte de Beaune and the Côte Chalonnaise, Chagny progressively attracts more and more curious tourists. Chagny, a Green Holiday resort and renowned gastronomic stopover, will seduce you with its many facets. Discover a rich cultural heritage (St Martin's Church, Apothecary, etc.), green tourism thanks to the "Voie Vert" (Green Way) which runs along the Canal du Centre, as well as numerous hiking trails between the vineyards and hills.



Rully:

Rully, a town nestled in lush greenery at the foot of Mont Varot and its famous caves of Agneux, boasts a splendid Napoleon III medieval castle, a 14th century church and numerous bourgeois houses. Cycle loops starting from this green way take through the village and on the reliefs of Rully. The GR 76 hiking trail crosses the west of the town and passes successively through limestone lawns, with forests and valleys covered with vines. Rully is also part of the routes of Saint Jacques de Compostelle.

Fragnes:

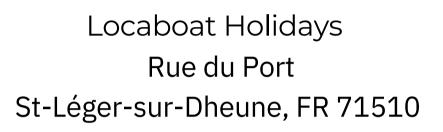
Welcome to Fragnes-La Loyère, a charming town located a few kilometers from Chalon-sur-Saône. Bordered by the Canal du Centre, river tourism enthusiasts will enjoy this marina, offering many services. Shops (bakery, restaurant, hairdresser), greenways, will allow you to spend a pleasant stay at the gates of the Chalonnaise coast and its renowned vintage wines.







Saint Léger sur Dheune



saint-leger-sur-dheune@locaboat.com Tel:+ 33 (0) 3 85 98 03 03 GPS:N 46°50'45.022 –E 04°38'1.623

Access to base :

- From the North or East : A6 to exit 24.1 Beaune, then D974 in the direction of Chagny/Santenay (28 km)
- From the South : A6 exit 25 Chalon-sur-Saône Nord, then D978 in the direction of Autun/Mercurey (20 km)
- Saint Léger sur Dheune Regional Train station (2 km)
- Le Creusot-Montchanin TGV Train station (17 km)
- Lyon St-Exupéry Airport(166 km)

More information at : www.penichette.com

direction of Chagny/Santenay (28 km) the direction of Autun/Mercurey (20 km)

